

31.28 Acres Hwy 52 East

Dothan, Alabama 36303

Property Highlights

- 31.28 Acres
- Residential Development
- 1,476 Ft. HWY 52 Frontage

OFFERING SUMMARY			
Sale Price	\$156,400		
Lot Size	31.28 Acres		

DEMOGRAPHICS				
Stats	Population	Avg. HH Income		
1 Mile	3,601	\$35,506		
5 Miles	49,872	\$48,876		
10 Miles	96,692	\$57,044		

Property Description

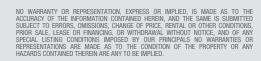
31.28 Acres available on Highway 52 East

For more information

Ken Bailey, CCIM, CPM

O: 334 790 4730 kbailey@talcor.com





107 Hidden Glen Way, Dothan, AL 36303 334 699 8000 tel naitalcor.com







For Sale

Land

31.28 Acres | \$156,400



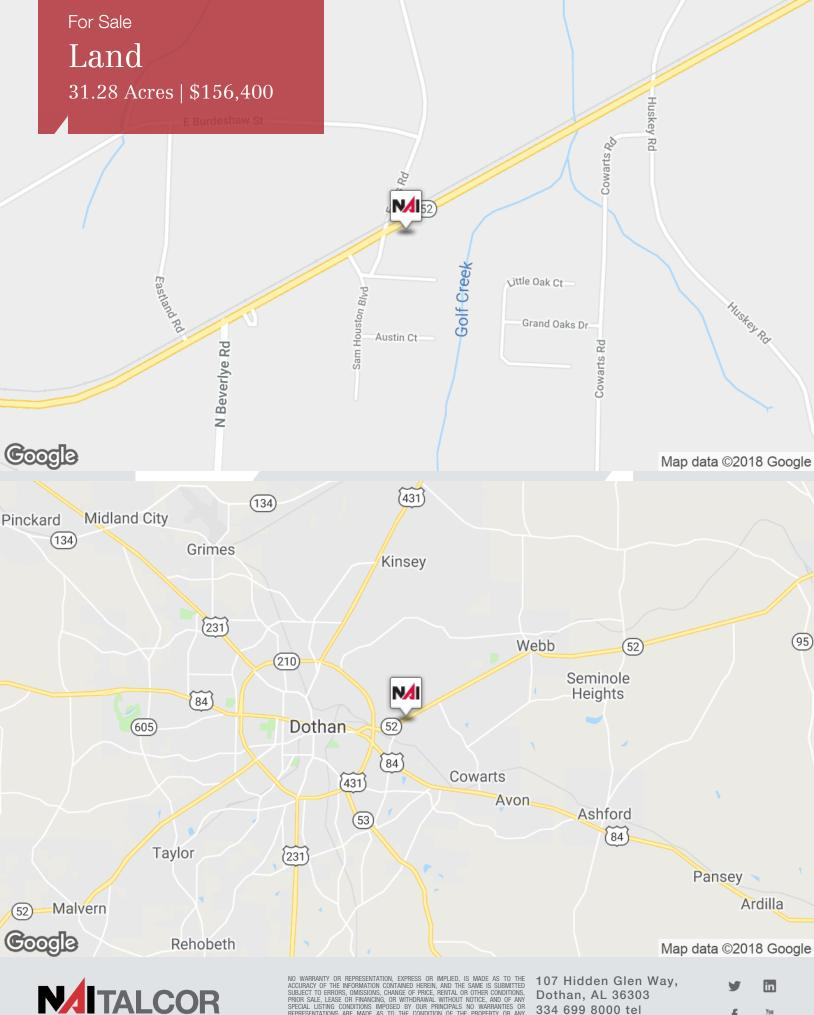










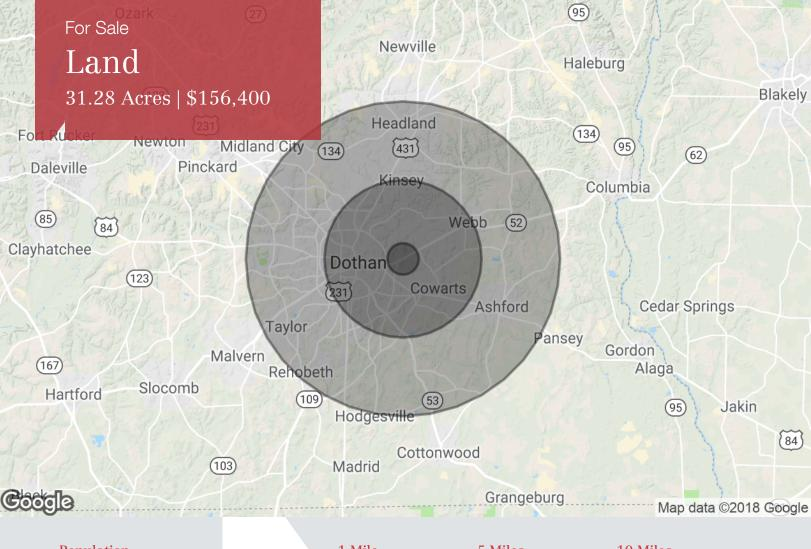




NO WARRANTY OR REPRESENTATION, EXPRESS OR IMPLIED, IS MADE AS TO THE ACCURACY OF THE INFORMATION CONTAINED HEREIN, AND THE SAME IS SUBMITTED SUBJECT TO ERRORS, OMISSIONS, CHANGE OF PRICE, RENTAL OR OTHER CONDITIONS, PRIOR SALE, LEASE OR FINANCING, OR WITHDRAWAL WITHOUT NOTICE, AND OF ANY SPECIAL LISTING CONDITIONS IMPOSED BY OUR PRINCIPALS NO WARRANTIES OR REPRESENTATIONS ARE MADE AS TO THE CONDITION OF THE PROPERTY OR ANY HAZARDS CONTAINED THEREIN ARE ANY TO BE IMPLIED.

naitalcor.com





Population	1 Mile	5 Miles	10 Miles
TOTAL POPULATION	3,601	49,872	96,692
MEDIAN AGE	34.8	37.4	37.7
MEDIAN AGE (MALE)	32.0	35.4	36.2
MEDIAN AGE (FEMALE)	36.6	39.0	38.9
Households & Income	1 Mile	5 Miles	10 Miles
TOTAL HOUSEHOLDS	1,359	19,568	37,092
# OF PERSONS PER HH	2.6	2.5	2.6
AVERAGE HH INCOME	\$35,506	\$48,876	\$57,044
AVERAGE HOUSE VALUE	\$158,275	\$150,993	\$159,526
Race	1 Mile	5 Miles	10 Miles
% WHITE	37.1%	58.1%	68.3%
% BLACK	61.2%	39.2%	28.9%
% ASIAN	1.3%	1.0%	1.0%
% HAWAIIAN	0.1%	0.0%	0.0%
% INDIAN	0.3%	0.4%	0.4%
% OTHER	0.1%	1.2%	1.3%
Ethnicity	1 Mile	5 Miles	10 Miles
% HISPANIC	0.8%	2.6%	2.7%

^{*} Demographic data derived from 2010 US Census









