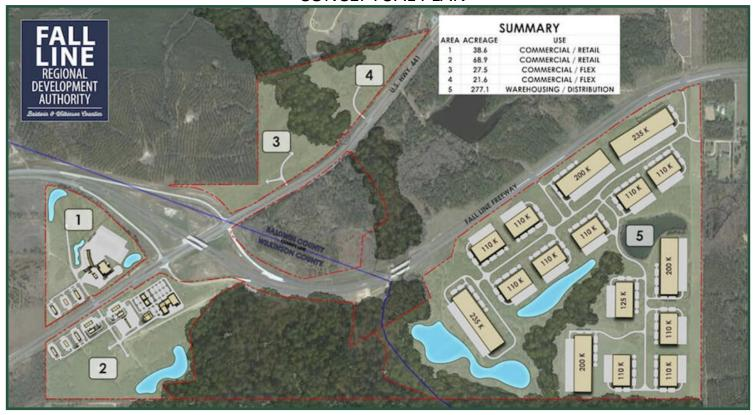
FOR SALE Fall Line Freeway Ivey, Georgia 31031



CONCEPTUAL PLAN



LOT SIZE: 107.50 Acres

Tract 1 - 38.6 Acres - Location for truck stop with retail, restaurants, etc.

Tract 2 - 68.9 Acres - Location for other retail, restaurants, etc.

UTILITES: Utilities are in Tract 3 & 4 and will need to bring to Tracts 1 & 2

Estimated time for utilities to be there is 12 to 18 months (Water & Sewer)

TRUCK TRAFFIC: The current semi truck traffic count is estimated at 1,000 trucks per day at the intersection

of Highway 441 and the Fall Line Freeway.

NOTES: • Convenient to Fall Line Freeway & Industrial Park

- Ideal for Truck Stop and other Industrial/Retail Development.
- See aerial map for nearest truck stops to subject property.
- Tract 5 conceptual of Industrial Park for Distribution and Warehousing
- The Fall Line Freeway (State Route 540) is a 215 mile long highway from Columbus, GA to Augusta GA. Also known as the "Middle Georgia Corridor."

Sale Price: Call Agent

FOR MORE INFORMATION CONTACT

Trip Wilhoit, CCIM, ALC 478-746-9421 (O) 478-960-4080 (C) trip@fickling.com

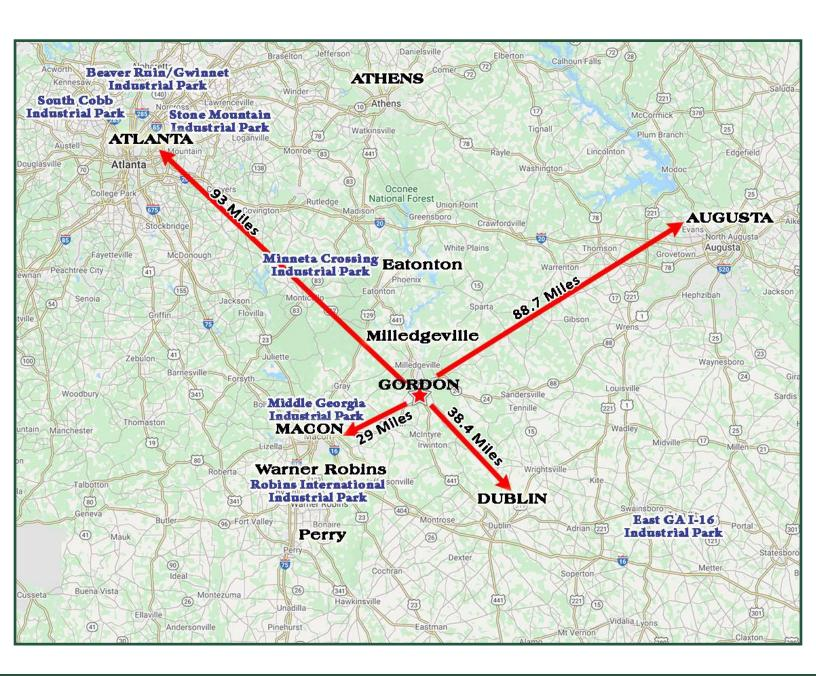
Patty Burns, CCIM, ALC 478-746-9421 (O) 478-951-5100 (C) patty@fickling.com

georgiacommercialrealestate.net | commercial.fickling.com

FOR SALE Fall Line Freeway Ivey, Georgia 31031



AREA MAP



FOR MORE INFORMATION CONTACT

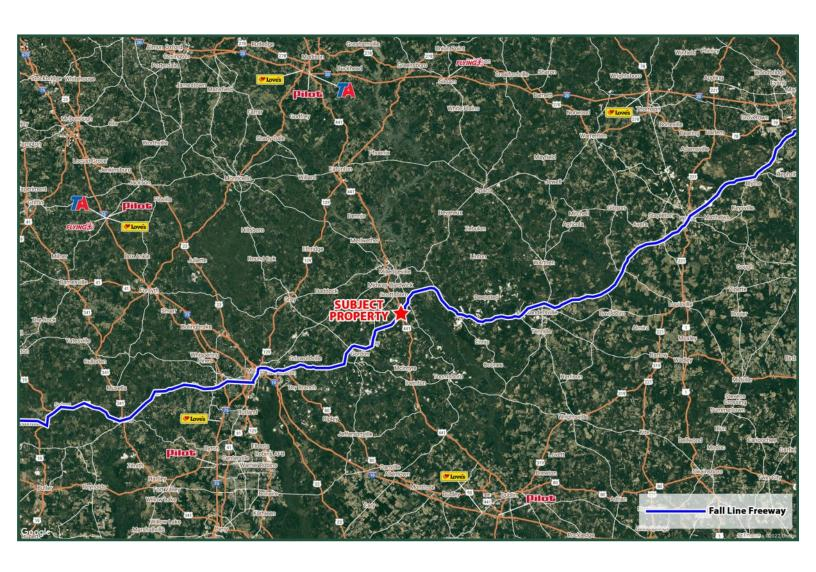
Trip Wilhoit, CCIM, ALC 478-746-9421 (O) 478-960-4080 (C) trip@fickling.com

Patty Burns, CCIM, ALC 478-746-9421 (O) 478-951-5100 (C) patty@fickling.com

georgiacommercialrealestate.net | commercial.fickling.com



AERIAL - FALL LINE FREEWAY & TRUCK STOP LOCATIONS



FOR MORE INFORMATION CONTACT

Trip Wilhoit, CCIM, ALC 478-746-9421 (O) 478-960-4080 (C) trip@fickling.com

Patty Burns, CCIM, ALC 478-746-9421 (O) 478-951-5100 (C) patty@fickling.com

georgiacommercialrealestate.net | commercial.fickling.com