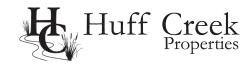
### **Development Opportunity**

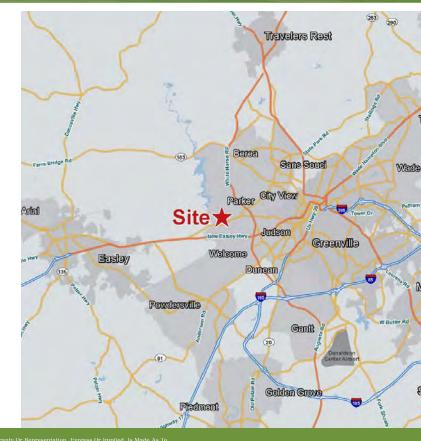
1010 Old Easley Highway Greenville, SC 29611





#### **Property Features**

- ±57 Acres of land ideal for development
- Greenville Tax Map #0238010403200 (P/O)
- Asking Price: \$55K/acre
- +-1,100' of frontage on Old Easley Highway
- +-1,260' of frontage on Old Bent Bridge Road
- R-S zoning
- All utilities available
- Less than 3 miles from the heart of downtown Greenville, SC
- Less than 1 mile from the intersection of U.S. Highway 123 & U.S. Highway 25





#### Location

1010 Old Easley Highway Greenville, SC 29611





# Property Photos 1010 Old Easley Highway Greenville, SC 29611













## Map Set

1010 Old Easley Highway Greenville, SC 29611

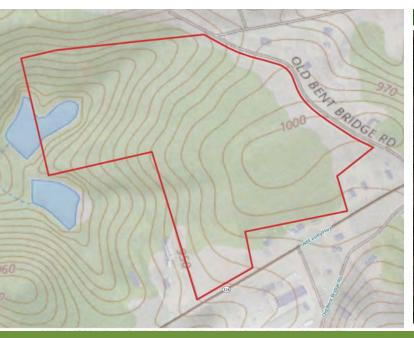




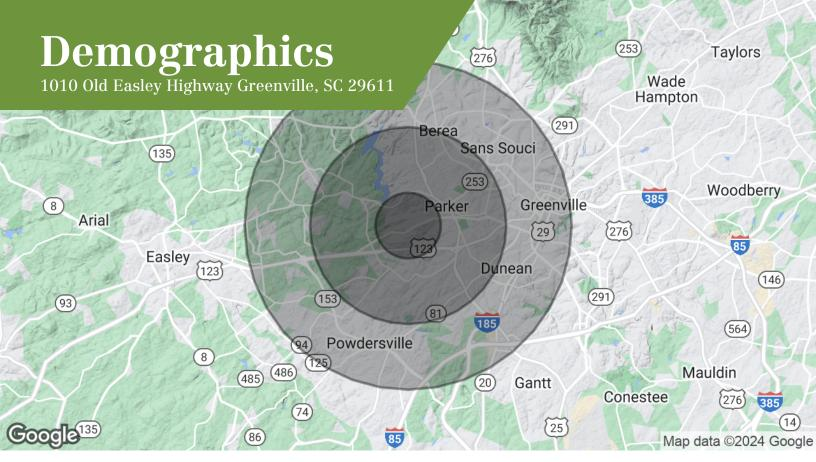












Population	1 Mile	3 Miles	5 Miles
Total population	1,594	36,172	100,839
Median age	39.8	37.0	38.2
Median age (male)	37.2	34.7	36.4
Median age (Female)	43.7	38.6	39.8
Households & Income	1 Mile	3 Miles	5 Miles
Households & Income Total households	1 Mile 618	3 Miles 14,882	5 Miles 44,763
Total households	618	14,882	44,763

<sup>\*</sup> Demographic data derived from 2020 ACS - US Census