4.82 acres in beautiful Colorado! \$151 down payment \$149/month

PROPERTY DETAILS

87.3057, -105.5034

- Size, Acres: 4.82

• APN: 70323890

• GPS Coordinates: 37.3057, -105.5034 County, State: Costilla County, Colorado Zoning: Estate Residential HOA Fees: No HOA

CLIMATE



Summer High: The July high is around 92 degrees

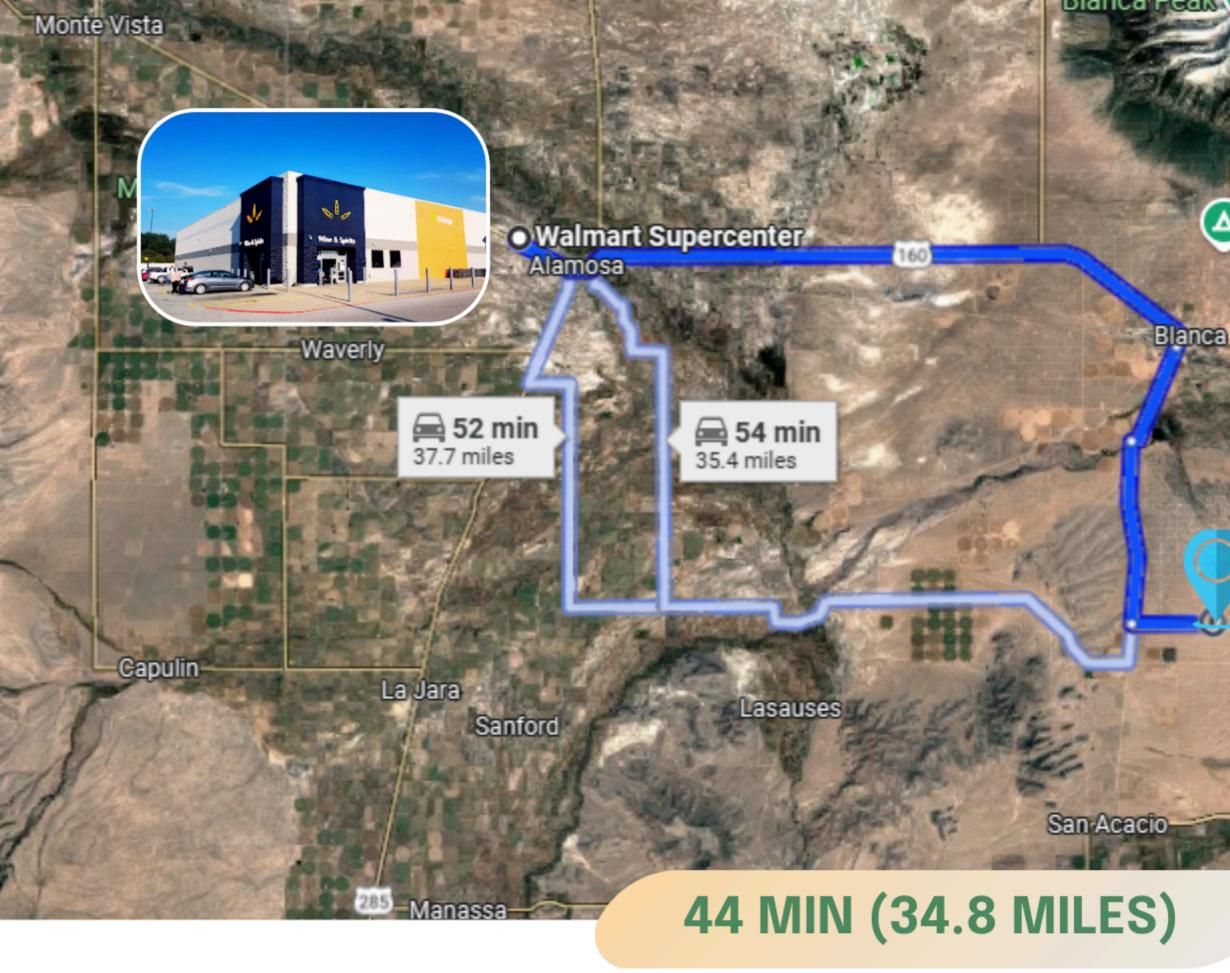
000

Rain: Averages 54 inches of rain a year



Winter Low: The January low is 30

Snow: Averages 4 inches of snow a year



THIS PROPERTY IS 44 MIN (34.8 MILES) TO WALMART SUPERCENTER IN ALAMOSA, CO.

Mesita

Stephens Private Campground Recently viewed Fort Garland Sangre De Cristo Ranches Trinchera Peak

San Luis

Muleslide



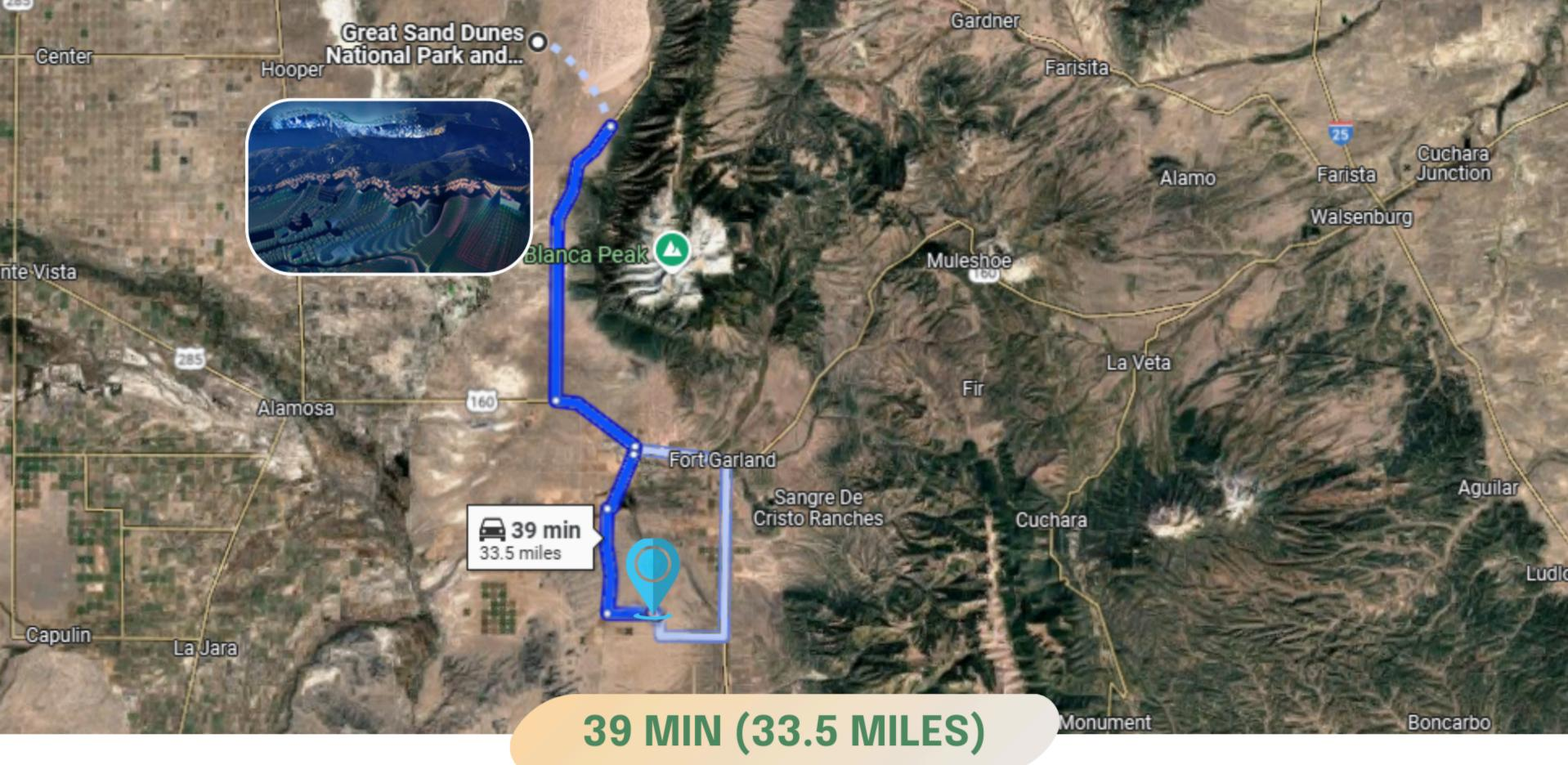
THIS PROPERTY IS 37 MIN (30.2 MILES) TO SAN LUIS VALLEY HEALTH REGIONAL MEDICAL CENTER IN ALAMOSA, CO.

Romeo Manassa


Sangre De **Cristo Ranches**

Chama

THIS PROPERTY IS 39 MIN (33.5 MILES) TO GREAT SAND DUNES NATIONAL PARK AND PRESERVE IN DUNCAN, CO.



NEARBY AIRPORTS



Denver International Airport



We pride ourselves in making sure the process is simple, quick and stress-free for you!

> We offer easy financing as well as a discounted cash price!

VISIT US FOR MORE PROPERTY LISTINGS Q https://lifetimelandusa.com

YOU MAY ALSO REACHUS AT:

682-382-9719
sales@lifetimelandusa.com
Lifetime Land USA
Ilifetimeland_usa

Our mission is to turn your dream of becoming a landowner into a reality.