

# Property Overview





Sale Price \$1,023,000

#### **OFFERING SUMMARY**

Property Type:

Acreage: 310± Acres

Price / Acre: \$3,300

City: Morris

County: Randolph

Farms & Nurseries Properties, Land

Investment, Timberland, Waterfront

Video: View Here

#### **PROPERTY OVERVIEW**

The Killingsworth Pataula Farm East offers 310 acres of excellent deer and turkey and duck hunting, plus fishing on over two miles of frontage on Pataula Creek, a major tributary to Lake Eufaula which is only a little over ten miles downstream. The property consists of 42 acres of fenced pasture, 2.9 acres of food plots and openings, 92 acres of 1990 Upland Natural Hardwood and Pine (recently groomed via an understory fuelwood harvest which left the mature overstory trees in place), and 173 acres of 1990 and very mature hardwoods and pines on bottomland and transitional lowland sites. A detailed timber map is available. There is also 0.16 miles of double frontage on clear running Deer Creek, and frontage on smaller creeks and drains, several of which originate on the property and have spring heads on the property. There are numerous potential pond sites on the property. Rounding out the water features are several wetland swamp areas and creek sloughs in the Pataula Creek bottom, offering great duck hunting opportunities. There are countless aesthetic homesites and power is available on the property. Cuthbert GA and Eufaula AL, and only about an hour from the cities of Columbus GA and Albany GA. 2.5 Hours to Atlanta, 2 Hours to Tallahassee, and 5.5 hours to Orlando.

# Complete Highlights





#### PROPERTY HIGHLIGHTS

- The Killingsworth Pataula Creek Farm has been in the same family for over five generations.
- 596 acres with mature pine & hardwood timber with pasture.
- Miles and miles of frontage on Pataula Creek, Deer Creek, and smaller creeks.
- Existing food plots.
- Old pond site that could be restored and multiple potential pond sites.
- · Countless homesites.
- County paved and dirt road frontage.
- Power located on road frontage.
- Excellent hunting for deer, turkey, ducks, and other game.
- Great fishing on Pataula Creek, adjoining Phillips Pond, and nearby Lake Eufaula.
- Peaceful country setting near Springvale yet close to Cuthbert, Eufaula, Columbus, & Albany.
- Membership available to 150 acre Phillips Pond just north of the property.
- Just minutes to 100,000 acre Lake Eufaula.

# Specifications & Features



#### **SPECIFICATIONS & FEATURES**

Land Types:

Taxes & Tax Year:

Farms & Nurseries Properties

Hunting & Recreation Properties

Land Investment

Timberland

Waterfront

Uplands / Wetlands: +-47% Uplands; +-53% bottomlands and transitional lowlands

Soil Types: Mostly loamy sands in the uplands; Kinston & Bibb Soils in the bottomlands

\$5536 in 2023. \*Not in Conservation Use Value Assessment (CUVA). If enrolled in CUVA, property tax could be reduced by

+-50%.

Zoning / FLU: Aq

2.3 miles on Pataula Creek (some double frontage); 0.16 miles on Deer Creek (double frontage). Additional smaller creeks, with at least three different

spring heads on the property.

Water Source & Utilities: Power is located on the county roads.

Road Frontage:

0.2 miles on paved County Rd 31 (Old
Union Church Rd/Cotton Hill Springvale
Rd): 1.1 miles on dirt County Rd 29 (Deer

Creek Rd) (double frontage)

Phillips Pond is a 150 acre lake just to the northwest of the property, which is a private lake owned by the Seller's family with memberships available for \$495 per

year. Lake Eufaula (Walter F George Reservoir) is 13 miles due west. Fencing:

Current Use:

Income Features:

Game Population Information:

Species:

Age of Stages of Timber:

**Current Management Information:** 

+-42 acre fenced pasture (fence encompasses additional timberland acreage).

Timber, pasture, hunting, fishing

+-42 acres fenced pasture; Periodic

timber income.

Deer, Turkey, Ducks, Hogs

Pine & Hardwood

Mature

Timber map is available.

Nearest Point of Interest:

# Location





#### **LOCATION & DRIVING DIRECTIONS**

Parcel:

GPS: 31.8512665, -84.9032184

 8.2 miles west from Cuthbert on US 82 to Springvale, turn right (north) on County Rd 31 (Old Union Church Rd/Cotton Hill Springvale Rd)

**Driving Directions:** 

 Travel north 1.9 miles to the Pataula Creek bridge where the property begins





# **Killingsworth Pataula Farm East**

Randolph County GA 310 Total Acres (GIS) +-

Parcels 010 002 & Part of 010 001



Springs

## TractNum, Descrip

- 2, Woods Road
- 2, Pataula Creek (+-2.2 miles)
- -·· 2, Creek/Drain

#### TractName

Killingsworth East

### TractNum, StrataNum

- 💴 1990 Upland Hardwood/Pine, +-92.1 ac
- 1990 Bottomland Hardwood, 172.9 ac

## TractNum, Descrip

- Fenced Pasture, +-42.2 ac
- Open, +-2.9 ac

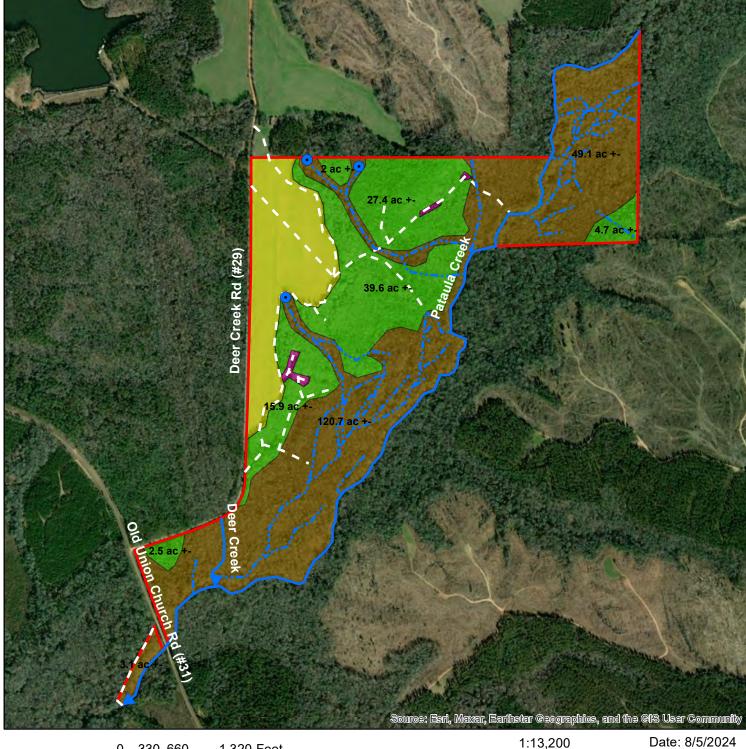
#### Notes:

\*Old Union Church Rd aka Cotton Hill Springvale Rd on Google Maps



www.matreforestry.com Albany GA 229-639-4973

Disclaimer: Map boundaries, acres, timber descriptions, and all other map data is not guaranteed. The map is not a survey plat. Mapped in ArcMap 10.5 GIS mapping software. Polygon (stand) acres are gross acres, and may include woods road acres, creek channel acres, etc.



0 330 660 1,320 Feet

1:13,200 1 inch equals 0.21 miles Date: 8/5/2024 1 in = 1,100 feet

# **Killingsworth Pataula Farm East**

Randolph County GA 310 Total Acres (GIS) +-

Parcels 010 002 & Part of 010 001





## TractNum, Descrip

- 2, Woods Road
- → 2, Pataula Creek (+-2.2 miles)
- 2, Creek/Drain

## TractName

Killingsworth East

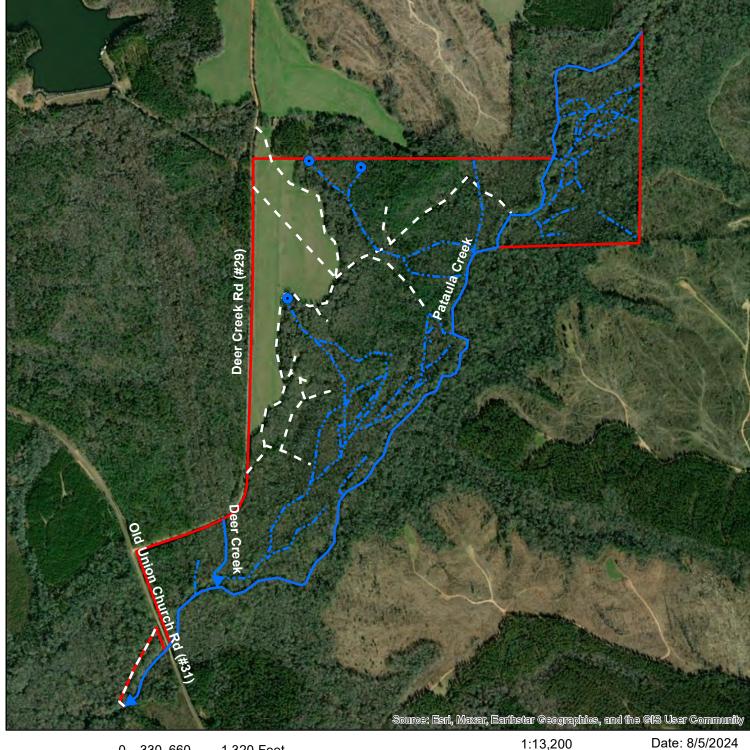
#### Notes:

\*Old Union Church Rd aka Cotton Hill Springvale Rd on Google Maps



www.matreforestry.com Albany GA 229-639-4973

Disclaimer: Map boundaries, acres, timber descriptions, and all other map data is not guaranteed. The map is not a survey plat. Mapped in ArcMap 10.5 GIS mapping software. Polygon (stand) acres are gross acres, and may include woods road acres, creek channel acres, etc.



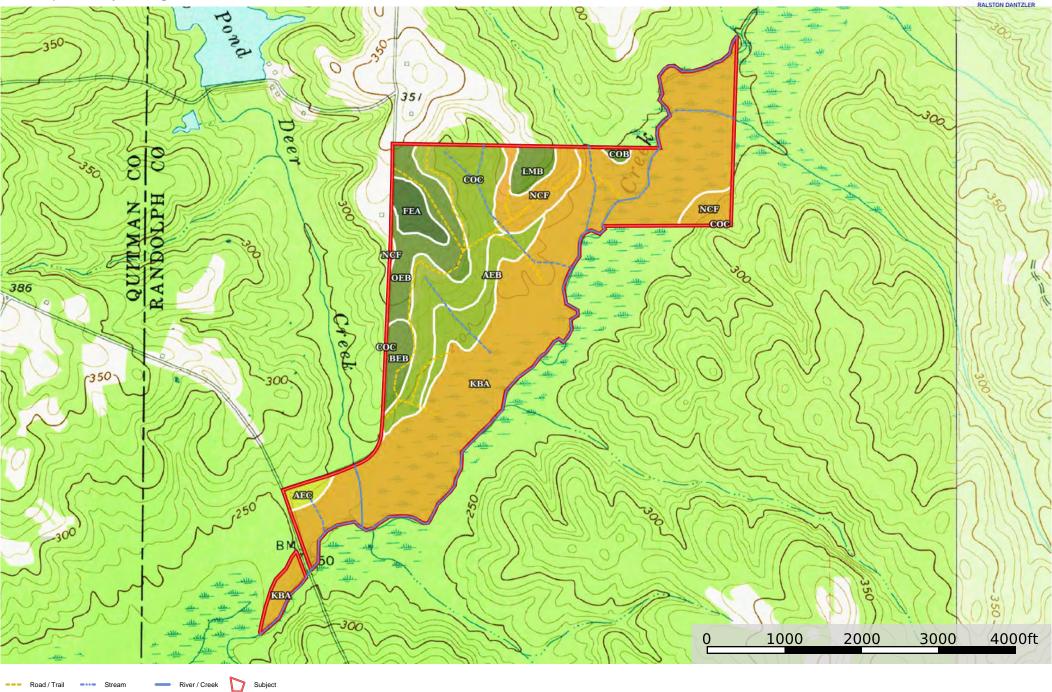
0 330 660 1,320 Feet

1:13,200 1 inch equals 0.21 miles Date: 8/5/2024 1 in = 1,100 feet

# **Killingsworth Pataula Farm East**

Randolph County, Georgia, 310 AC +/-





--- Road / Trail

---- Stream

River / Creek

# All Polygons 308.21 ac

| SOIL CODE | SOIL DESCRIPTION  | N ACRES % CPI |       | СРІ | NCCPI | CAP  |
|-----------|---|---------------|-------|-----|-------|------|
| КВА       | Kinston and Bibb soils, 0 to 2 percent slopes, frequently flooded | 176.1<br>9    | 57.16 | 0   | 30    | 6w   |
| CoC       | Cowarts loamy sand, 5 to 8 percent slopes                         | 44.36         | 14.39 | 0   | 44    | 3e   |
| OeB       | Orangeburg loamy sand, 2 to 5 percent slopes                      | 23.42         | 7.6   | 0   | 69    | 2e   |
| NcF       | Nankin-Cowarts complex, 15 to 35 percent slopes                   | 20.64         | 6.7   | 0   | 16    | 6e   |
| AeB       | Ailey loamy sand, 2 to 5 percent slopes                           |               | 5.49  | 0   | 26    | 3s   |
| FeA       | Faceville sandy loam, 0 to 2 percent slopes                       |               | 2.53  | 0   | 77    | 1    |
| BeB       | Benevolence loamy sand, 0 to 5 percent slopes                     | 7.77          | 2.52  | 0   | 67    | 2e   |
| LmB       | Lucy loamy sand, 0 to 5 percent slopes                            |               | 2.06  | 0   | 51    | 2s   |
| AeC       | Ailey loamy sand, 5 to 8 percent slopes                           |               | 1.15  | 0   | 26    | 4s   |
| СоВ       | Cowarts loamy sand, 2 to 5 percent slopes                         |               | 0.4   | 0   | 45    | 2e   |
| TOTALS    |   | 308.2<br>1(*) | 100%  | -   | 36.39 | 4.75 |

<sup>(\*)</sup> Total acres may differ in the second decimal compared to the sum of each acreage soil. This is due to a round error because we only show the acres of each soil with two decimal.

# | Subject 302.88 ac

| SOIL CODE | SOIL DESCRIPTION ACRES  |               | %     | СРІ | NCCPI | CAP  |
|-----------|---|---------------|-------|-----|-------|------|
| КВА       | Kinston and Bibb soils, 0 to 2 percent slopes, frequently flooded | 170.8<br>6    | 56.41 | 0   | 30    | 6w   |
| CoC       | Cowarts loamy sand, 5 to 8 percent slopes                         | 44.36         | 14.65 | 0   | 44    | 3e   |
| OeB       | Orangeburg loamy sand, 2 to 5 percent slopes                      | 23.42         | 7.73  | 0   | 69    | 2e   |
| NcF       | Nankin-Cowarts complex, 15 to 35 percent slopes                   |               | 6.81  | 0   | 16    | 6e   |
| AeB       | Ailey loamy sand, 2 to 5 percent slopes                           |               | 5.59  | 0   | 26    | 3s   |
| FeA       | Faceville sandy loam, 0 to 2 percent slopes                       |               | 2.57  | 0   | 77    | 1    |
| BeB       | Benevolence loamy sand, 0 to 5 percent slopes                     | 7.77          | 2.57  | 0   | 67    | 2e   |
| LmB       | Lucy loamy sand, 0 to 5 percent slopes 6.35 2.1 0                 |               | 51    | 2s  |       |      |
| AeC       | Ailey loamy sand, 5 to 8 percent slopes 3.53 1.17 0               |               | 26    | 4s  |       |      |
| СоВ       | Cowarts loamy sand, 2 to 5 percent slopes                         |               | 0.41  | 0   | 45    | 2e   |
| TOTALS    |   | 302.8<br>8(*) | 100%  | -   | 36.5  | 4.73 |

<sup>(\*)</sup> Total acres may differ in the second decimal compared to the sum of each acreage soil. This is due to a round error because we only show the acres of each soil with two decimal.

# Subject 5.33 ac

| SOIL CODE | SOIL DESCRIPTION  |  | %   | СРІ | NCCPI | CAP |
|-----------|---|--|-----|-----|-------|-----|
| KBA       | Kinston and Bibb soils, 0 to 2 percent slopes, frequently flooded |  | 100 | 0   | 30    | 6w  |


| TOTALS | 5.33(* | 100% | - | 30.0 | 6 |
|--------|--------|------|---|------|---|
|--------|--------|------|---|------|---|

(\*) Total acres may differ in the second decimal compared to the sum of each acreage soil. This is due to a round error because we only show the acres of each soil with two decimal.

| Increased Limitations | and Haza   | ards  |       |         |       |   |   |   |
|-----------------------|------------|-------|-------|---------|-------|---|---|---|
| Decreased Adaptabili  | ty and Fro | eedom | of Ch | noice I | Jsers |   |   |   |
| Land, Capability      |            |       |       |         |       |   |   |   |
|                       | 1          | 2     | 3     | 4       | 5     | 6 | 7 | 8 |
| 'Wild Life'           |            |       |       |         |       |   |   |   |
| Forestry              |            | •     |       |         |       |   |   |   |
| Limited               |            |       |       |         |       |   |   |   |
| Moderate              |            |       |       |         |       |   |   |   |
| Intense               |            |       |       |         |       |   |   |   |
| Limited               |            |       |       |         |       |   |   |   |
| Moderate              |            |       |       |         |       |   |   |   |
| Intense               |            |       |       |         |       |   |   |   |
| Very Intense          |            |       |       |         |       |   |   |   |

# **Grazing Cultivation**

- (c) climatic limitations (e) susceptibility to erosion
- (s) soil limitations within the rooting zone (w) excess of water



# Additional Photos











# Advisor Biography





MIKE MATRE, ALC, RF, ACF

Senior Advisor

mike.matre@svn.com

Direct: 877.518.5263 x464 | Cell: 229.869.1111

#### PROFESSIONAL BACKGROUND

Mike Matre, ALC, RF, ACF is a Senior Advisor at SVN | Saunders Ralston Dantzler Real Estate in Thomasville, Georgia.

Mike currently lives in Leesburg, Georgia with his wife, Joy, and their daughters. Leesburg is located in the heart of Southwest Georgia where land is always in high demand thanks to great wildlife, wildlife habitat, outdoor recreation opportunities, location near the Gulf & Atlantic coasts, soils, water, and markets for timber and agriculture products. Mike grew up in Southwest Georgia in the city of Albany.

Mike specializes in land sales, land acquisitions, land management, land development, land investment analysis, timber sales and appraisal, and complete forestry services. He also runs his own forestry business through Matre Forestry Consulting, Inc., which he founded in 1999.

Mike holds a real estate broker license and a forestry license in Georgia and Alabama. He is also an Accredited Land Consultant, a member of the Association of Consulting Foresters, and a member of the Society of American Foresters. Throughout his career, Mike has become a recipient of the Realtors Land Institute Apex Award, a recipient of the UGA Bulldog 100 Award, and a recipient of the Society of American Foresters Award of Excellence in Forestry. He has a Bachelor of Science in Forest Resources and a Minor equivalent in Real Estate/Business from the University of Georgia. Mike is also an officer at Americus Baptist Temple church. Mike is passionate about helping his clients achieve their land investment goals. On behalf of his clients, Mike has sold over 100 land transactions representing over \$60,000,000 in sales volume. He also actively manages clients' land properties in Georgia and Alabama

SVN | Saunders Ralston Dantzler

203 E Monroe St. Thomasville, GA 31792



# ONE OF AMERICA'S BEST BROKERAGES

LändReport

2011-2023
BEST
BROKERAGES

One of America's Best Brokerages



APEX 2022 Top
National Producer



FLORIDA

500

Most Influential
Business Leaders 2019

Dan Student ALE, CLIM
Bloomer

Most Influential
Business Leaders



Largest Commercial Real Estate Brokers in Tampa Bay Inc. 5000 Regionals FLORIDA 2021

Ranked 210 on Inc. 5000 Regional List



## For more information visit www.SVNsaunders.com

#### **HEADQUARTERS**

1723 Bartow Rd Lakeland, FL 33801 863.648.1528

#### ORLANDO

605 E Robinson Street, Suite 410 Orlando, Florida 32801 386.438.5896

#### **NORTH FLORIDA**

356 NW Lake City Avenue Lake City, Florida 32055 352,364,0070

#### **GEORGIA**

203 E Monroe Street Thomasville, Georgia 31792 229.299.8600

#### **ARKANSAS**

112 W Center St, Suite 501 Fayetteville, Arkansas 72701 479.582.4113

©2024 Saunders Ralston Dantzler Real Estate. All SVN® Offices Independently Owned and Operated SVN | Saunders Ralston Dantzler Real Estate is a full-service land and commercial real estate brokerage representing buyers, sellers, investors, institutions, and landowners since 1996. We are recognized nationally as an authority on all types of land, including agriculture, ranch, recreation, and residential development. Our commercial real estate services include property management, leasing and tenant representation, valuation, business brokerage, and advisory and counseling services for office, retail, industrial, and multifamily properties. Our firm also features an auction company, a forestry division, international partnerships, and extensive expertise in conservation easements. Located in Florida, Georgia, and Alabama, we provide proven leadership and collaborative expertise backed by the strength of the SVN® global platform.

























