



SUMMARY

Price Per Lot: Total Acreage: Zoning:

13.26 Acres A-1 (Farm -Residential District)

\$45,000/Lot

PROPERTY HIGHLIGHTS

- Four (4) residential lots
- Expansive lots (over 3 acres each) ideal for custom-built homes
- Private paved road
- North of downtown Gregory in Unadilla Township
- Livingston County
- Stockbridge school district
- High-speed fiber optics available
- Close proximity to Howell, Brighton, Chelsea, Pinckney, and Ann Arbor

Building	208 East Washington Street Ann Arbor, MI 48104		734.663.0501
relationships.	Charlie Koenn	734.926.0230	CKOENN@SWISHERCOMMERCIAL.COM
-			SWISHERCOMMERCIAL.COM



PROPERTY DESCRIPTION

Discover the perfect opportunity to build your dream home in a serene, rural setting. These 4 residential lots are situated on a private paved road located just north of downtown Gregory in Unadilla Township, Livingston County, offer country living at its finest. Each lot is spacious, with beautiful surroundings. Stockbridge school district.

Available Lots:

- Lot 1: 3.23 acres/Parcel #13-15-100-011- PENDING
- Lot 2: 3.23 acres/Parcel #13-15-100-012 -SOLD
- Lot 4: 3.23 acres/Parcel #13-15-100-014 SOLD
- Lot 6: 3.57 acres/Parcel #13-15-100-016 SOLD

Pricing:

• \$45,000 per lot

Key Features:

- Expansive lots, ideal for custom-built homes
- Paved road access for easy commuting and travel
- High-speed fiber optics available for modern connectivity needs
- Beautiful rural surroundings with nearby amenities

Location Highlights:

- Situated in Unadilla Township, part of Livingston County
- Just north of downtown Gregory

• Close proximity to several major towns and cities, including Howell, Brighton, Chelsea, Pinckney, and Ann Arbor

• Enjoy the peace and quiet of country living, with convenient access to urban amenities

Build your dream home on these spacious lots and enjoy the best of rural life while staying connected with modern amenities. Contact us today for more information or to schedule a visit!

Building relationships.

208 East Washington Street Ann Arbor, MI 48104

734.663.0501

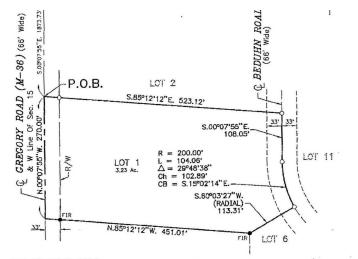
Charlie Koenn

734.926.0230

CKOENN@SWISHERCOMMERCIAL.COM

Swisher

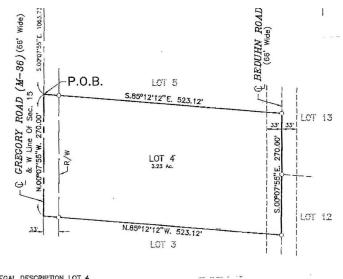
GREGORY RIDGE RD, GREGORY, MI 48137



LEGAL DESCRIPTION LOT 1

A Part Of the Northwest Quarter of Section 15, Town 1 North, Range 3 East, Unadilla Township, Livingston County, Michigan Mare Particularly Described As Follows:

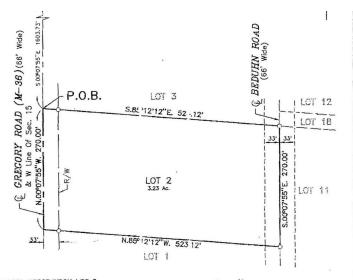
Commencing At The Northwest Corner of Sold Section 15; Thence South 00'07'55" East 1873.73 Feet Along The West Line of Sold Section 15, Also Being The Centerine Of Gregory Road (66" Wide) To The Point Of Beginning; Thence Along Sold Centerine The Following Two (2) Courses: 1.) South 00'07'55" East 108.05 Feet; 2.) Southeastry Along The Arc Of A Curve To The Left Hoving A Rodus Of 200.00 Feet, An Arc Length Of 104.06 Fret, A Centrol Angle Of 29'48'38", And A Chord Bearing South 15'02'14" East 102.28 Feet; Thence North 85'72'12" West 45LOI Feet To The Centerline Of Soid Gregory Road; Thence North 85'72'12" West 45LOI Feet To The Centerline Of Soid Gregory Road; Thence North 85'72'12" West 45LOI Feet To The Centerline Of Soid Gregory Road; Thence North 85'72'12" West 45LOI Feet To The Centerline Of Soid Gregory Road; More Or Less. Subject To All Legal Highways, Ecsements, A 66 Foot Wide Private Roadway Ecsement, Commonly



LEGAL DESCRIPTION LOT 4

A Part Of The Northwest Quarter Of Section 15, Town 1 North, Range 3 East, Unadilla Yownship, Livingston County, Michigan More Particularly Described As Follows:

Commencing At The Northwest Corner Of Sold Section 15; Thence South 0007755° East 1063,73 Feet Along The West Line Of Sold Section 15, Also Being The Centerline Of Gregory Road (66° Wide) To The Point Of Beginning; Thence South 857212° East 52.312 Feet To The Centerline Of A Privale Road (66° Wide); Thence Along Sold Centerline South 0007755° East 27.000 Feet; Thence North 857212° East 52.312 Feet To The Centerline Of Sold Gregory Road; Thence North 0007753° West 27.000 Feet Along Sold Centerline To The Point Of Beginning. Containing 3.23 Acres, Nora Or Less. Subject To All Legal Highways, Easternants, A 66 Feet Wide Private Roadway Easement, Commonly Known As Beduhn Road And Restrictions Of Record, If Any.

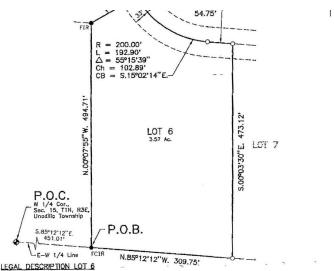


ſ

LEGAL DESCRIPTION LOT 2

A Part Of The Northwest Quarter Of Section 15. Town 1 North, Hange 3 East, Unadilla Township, Livingston County, Michigan Mare Particularly Described As Follows:

Commencing At The Northwest Corner to Calification Statement of Content of Co



A Part of The Northwest Quarter of Section 15, Town 1 North, Range 3 East, Unadilla Yownship, Livingston County Michigan More Particularly Described As Follows:

Commencing At The West Corner Of Scid Section 15; Thence South 85'12'12" East 451.01 Feet Along The East-West (74 Line Of Scid Section 15, To The Point Of Beginning; Thence North 00'02'55' West 494.71 Feet Thence North 00'03'27" East 113.31 Feet To The Centerline Of A Private Road (56' Wide); Thence Along Scid Centerline The Following Two (2) Courses: 1). Southeasterly Along The Arc Of A Curve To The Left Having A Rodius Of 200.00 Feet, An Arc Length Of 192.90 Feet, A Central Angle Of 55'15'39", And A Chord Bearing South 15'02'14" East 102.89 Feet; 2). Thence South 55'12'12" Kest 309.75 Feet; Thence South 55'12'12" West 309.75 Feet; Thence North B5'12'12" West 309.75 Feet; Along Soid Ecst-West 1/4 Line; Thence North B5'12'12" West 309.75 Feet;

Building relationships.

208 East Washington Street Ann Arbor, MI 48104

734.663.0501

Charlie Koenn

734.926.0230

CKOENN@SWISHERCOMMERCIAL.COM





Building relationships.

208 East Washington Street Ann Arbor, MI 48104

Charlie Koenn

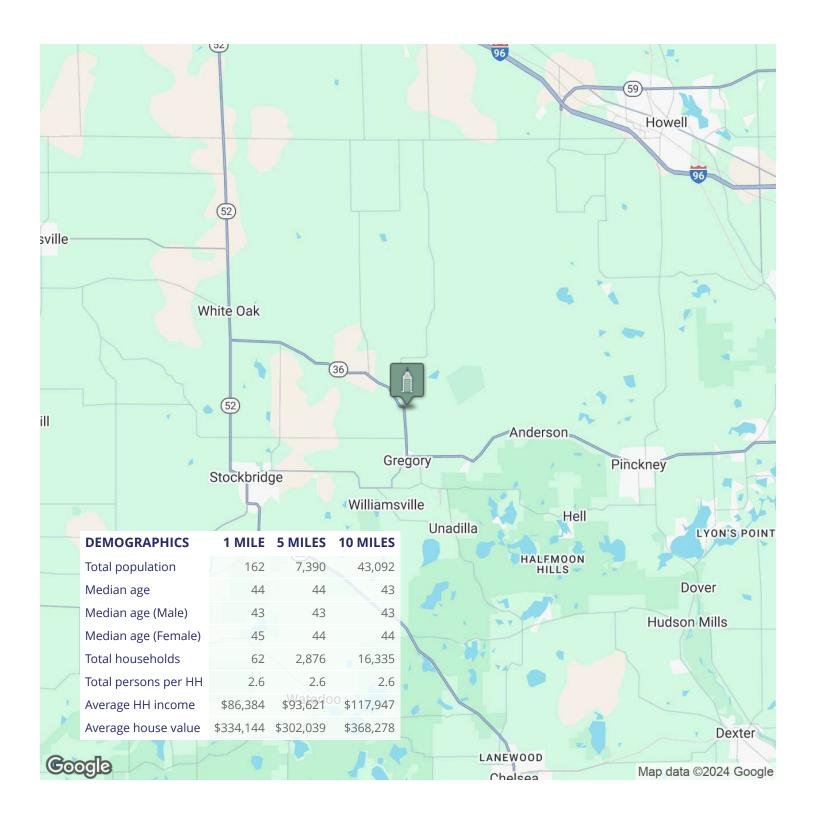
734.663.0501

734.926.0230

CKOENN@SWISHERCOMMERCIAL.COM

SWISHERCOMMERCIAL.COM





Building relationships.

208 East Washington Street Ann Arbor, MI 48104 734.663.0501 734.926.0230 CKOENN@SWISHERCOMMERCIAL.COM

Charlie Koenn

SWISHERCOMMERCIAL.COM